BUILDING WISE ESLISTATEMENT

BUILDING WISE FSI ST	AIEMENI									
BUILDING		FSI AF	REA		DAI CONV	PASSAGE	STAIR	LIFT	TENEMENTS	TOTAL
BUILDING	COMM.	RESI.	IND.	SPEC.	BALCONT	PASSAGE	STAIR	LIFI	I EINEINIEIN I S	FSI AREA
A-2 (HOME)	0.00	199.71	0.00	0.00	10.08	0.00	19.68	0.00	1	199.71
Total	0.00	199.71	0.00	0.00	10.08	0.00	19.68	0.00	1	199.71

FRONT ELEVATION

FLOOR WISE FSI STATEMENT: A (HOME) TOTAL BALCONY PASSAGE STAIR LIFT TENEMENTS FSI AREA RESI. IND. SPEC. PARAPETWALLOUTLINE 0.00 0.00 0.00 0.00 0.00 0.00 0.00 0.00 66.57 SECOND FLOOR 0.00 0.00 0.00 6.56 0.00 0.00 6.56 66.57 FIRST FLOOR 66.57 0.00 3.36 0.00 0.00 66.57 GROUND FLOOR 0.00 66.57 0.00 0.00 3.36 0.00 6.56 0.00

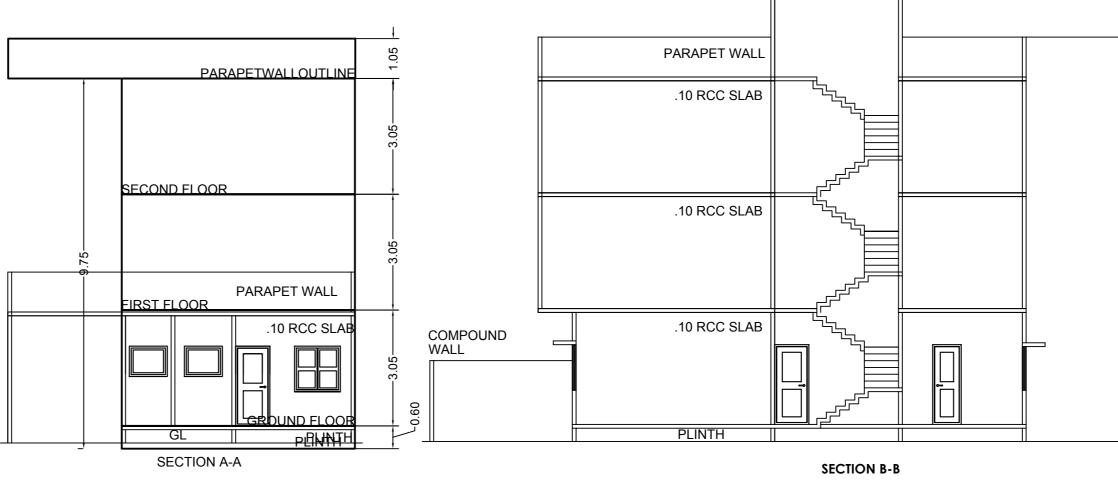
0.00

10.08

0.00

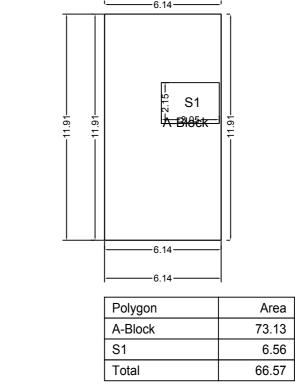
19.68

0.00

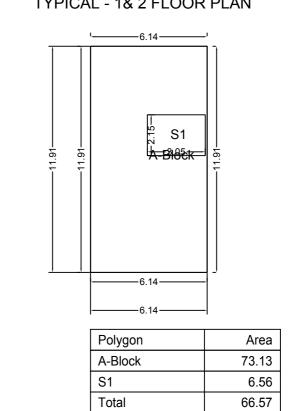


199.71





TYPICAL -	1& 2 FLOOR	PI AN
1 11 10/ (L	IG Z I LOOK	I L/ \I



1. AREA OF PLOT	162.00				
2. DEDUTIONS (From Gross F					
(a) ROAD SETBACK AREA	0.00				
(b) OTHERS			0.00		
Total (a+b)	0.00				
3. BALANCE PLOT AREA	162.00				
4. PERMISSIBLE F A R FACT	OR		Not Allowed		
PERMISSIBLE BUILT UP AI	REA		0.00		
5. SPECIAL CASES F A R			0.00		
6. TOTAL PERMISSIBLE BUIL	_T UP AREA		0.00		
7. PROPOSED AREAS					
(a) PROPOSED RESIDEN	199.71				
(b) PROPOSED COMMER	RCIAL AREA		0.00		
(c) PROPOSED INDUSTR	IAL AREA		0.00		
(d) PROPOSED SPECIAL	USE AREA		0.00		
TOTAL PROPOSED AREA	199.71				
8. EXCESS SERVICE AREA	0.00				
9. EXISTING BUILT UP AREA	0.00				
10. OTHERS (SUBSTRUCTUR	0.00				
11. TOTAL BUILT UP AREA PR	199.71				
12. CONSUMED FAR	1.2328				
13. TOTAL SLAB AREA	13. TOTAL SLAB AREA				
14. COVERAGE AREA	ROPOSED				
	NA	66.5	57 (41.09%)		
I					

SQ.M.

SEAL OF APPROVAL

AREA STATEMENT

SPECIFICATIONS

CERTIFIED THAT I HAVE SURVEYED THE PLOT UNDER REFERENCE ON AND THAT THE DIMENTIONS OF THE SIDES, ETC. OF THE PLOT STATED ON THE PLAN ARE AS MEASURED ON THE SIDES, ETC. OF THE PLOT STATED ON THE PLAN ARE AS MEASURED ON THE SITE AND THE AREA SO WORKED OUT IS ________SQUARE METRES AND TALLIES WITH THE AREA STATED IN THE DOCUMENT OF OWNERSHIP / TOWN PLANNING SCHEME RECORDS.

CERTIFICATE OF AREA

SIGN OF ARCHITECT/ENGINEER/SUPERVISOR

LEGEND	
PLOT BOUNDARY SHOWN THICK BLACK	
PROPOSED WORK SHOWN RED FILLED IN	
DRAINAGE LINE SHOWN RED DOTTED	
WATERLINE SHOWN BLUE DOTTED	
EXISTING TO BE RETAINED HATCHED	V///////
DEMOLISHION SHOWN HATCHED YELLOW	

PROJECT INFORMATION

PLOT NO:	WARD :
ZONE :	COLONY:
INDORE. (M.P.)	

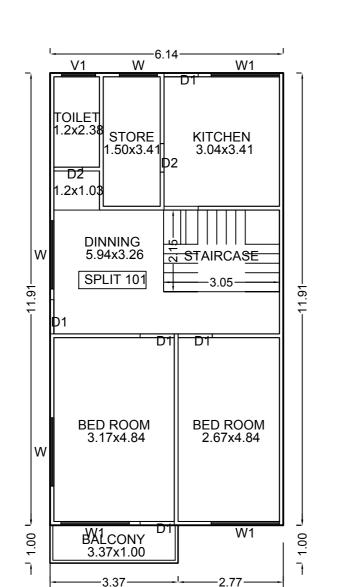
OWNER'S NAME AND SIGNATURE

NAME :	
LICENSE NO:	
B.O. NAME :	B. I. NAME :
PREVIOUS SANCTION MEMO NO:	
RCHITECT NAME	

	JOB NO.	DRG.NO.	SCALE	DR	AWN BY	Cŀ	HECKED BY
Λ			1:100				
Z	INWARD NO	DINWD			DATE		31-10-2012
•	KEY NO	396			SHEET N	Ю	1/1

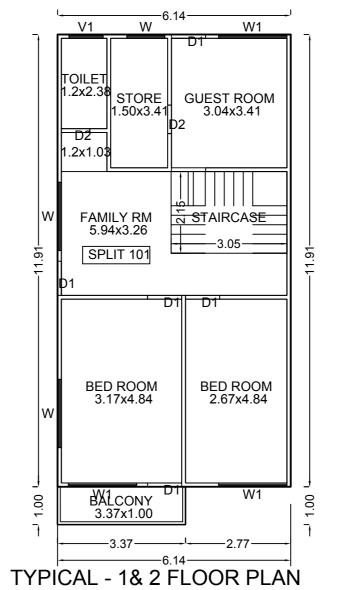
-5.00	COVERED GARAGE	C/J
-18.00(P)	2.44	A-2 (HOME) Building Height: 9.75 Mtrs No of Floors MAIN PLOT
	2 2.8 6	BAL ABOVE 6.56
	•	9.00(P)———————————————————————————————————

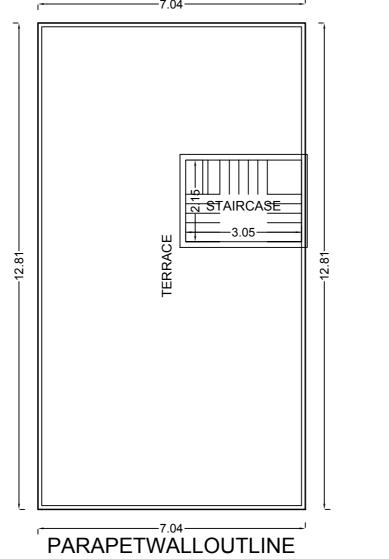
LAYOUT PLAN

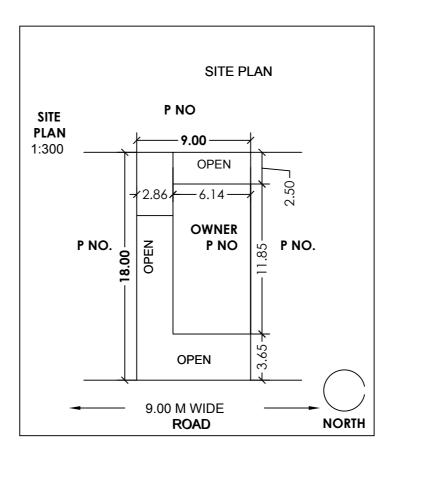


GROUND FLOOR PLAN

BACK ELEVATION







FOUNDATION