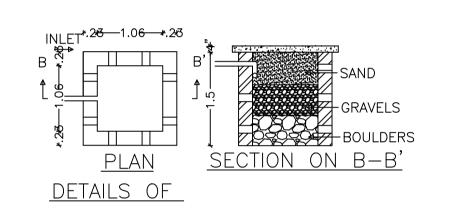
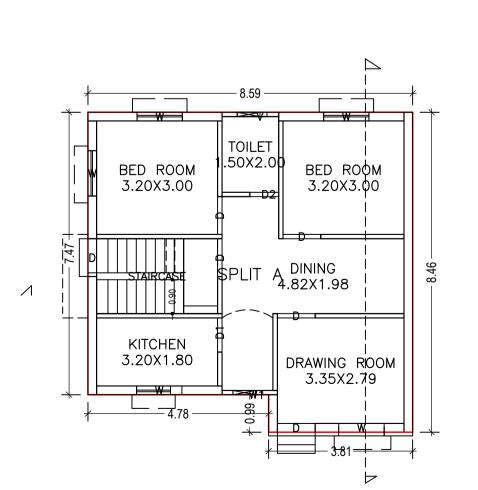


ROAD

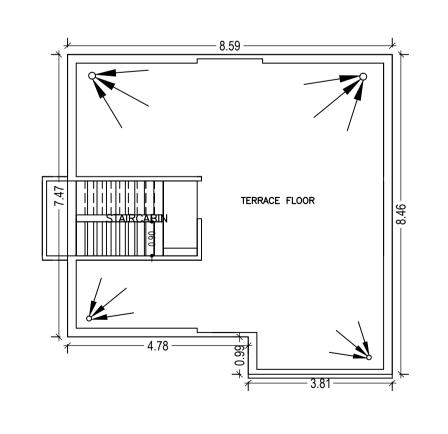
.32(P)





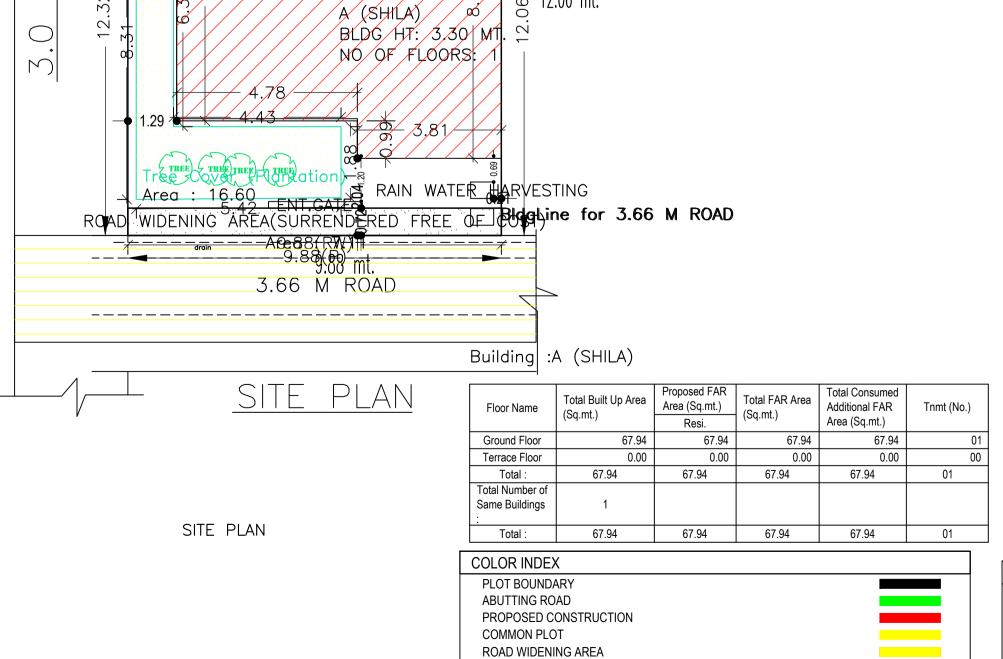
GROUND FLOOR PLAN

(Proposed) (SCALE 1:100)



TERRACE FLOOR PLAN

(SCALE 1:100)



EXISTING (To be retained)
EXISTING (To be demolished)

VERSION NO.: 1.0.21 VERSION DATE: 28/09/2017 Plot Use: Residential Plot SubUse: Bungalow/ Dwe Plot/SubPlot No: 3784 North: CTS No RINA DEVI South: Road Width - ROAD East: Road Width - 3.66 M	elling / Non Apartment e: NA
Plot Use: Residential Plot SubUse: Bungalow/ Dwe PlotNearbyReligiousStructure Plot/SubPlot No: 3784 North: CTS No RINA DEVI South: Road Width - ROAD	elling / Non Apartment e: NA
Plot SubUse: Bungalow/ Dwe PlotNearbyReligiousStructure Plot/SubPlot No: 3784 North: CTS No RINA DEVI South: Road Width - ROAD	e: NA
Plot SubUse: Bungalow/ Dwe PlotNearbyReligiousStructure Plot/SubPlot No: 3784 North: CTS No RINA DEVI South: Road Width - ROAD	e: NA
PlotNearbyReligiousStructure Plot/SubPlot No: 3784 North: CTS No RINA DEVI South: Road Width - ROAD	e: NA
Plot/SubPlot No: 3784 North: CTS No RINA DEVI South: Road Width - ROAD	
North: CTS No RINA DEVI South: Road Width - ROAD	
South: Road Width - ROAD	
Fast: Road Width - 3 66 M	
West: Plot No 3785	
	SQ.MT.
(A)	120.4
	7.1
	7.1
(A-Deductions)	113.32
ross Plot Area)	
,	7.1
	16.60
	23.7
(A-Deductions)	96.7
(A-Deductions)	113.3
(A-Deductions)	120.44
a (70.00 %)	79.33
59.95 %)	67.9
(59.95 %)	67.9
0.05 %)	11.3
	180.6
	180.6
	67.9
	67.9
	67.9
	0.50
	112.73
	112.11
	67.9
	RAVI KUMAR
	TO COLORO II C
	SHILA DEVI
	SHILA DEVI
ALITHORITY	LOCAL BODY
AUTHORITI	LOCAL BODT
	(A-Deductions) (A-Deductions) (A-Deductions)

SCHEDULE OF DOOR:

BUILDING NAME	NAME	LENGTH	HEIGHT	NOS
A (SHILA)	D2	0.76	2.10	01
A (SHILA)	D1	0.90	2.10	01
A (SHILA)	D	1.00	2.10	05
		<i>t.</i>		

SCHEDULE OF WINDOW/VENTILATION:

BUILDING NAME	NAME	LENGTH	HEIGHT	NOS
A (SHILA)	V	0.79	1.20	01
A (SHILA)	W	1.20	1.20	05

FAR & Tenement Details (Table 4c-1)

Building	No. of Same	Total Built Up Area (Sg.mt.)	Proposed FAR Area (Sq.mt.)	Total FAR Area	Total Consumed Additional FAR	Tnmt (No.
	Bidg	Area (Sq.mi.)	Resi.	(34.1111.)	Area (Sq.mt.)	
A (SHILA)	1	67.94	67.94	67.94	67.94	
Grand Total:	1	67.94	67.94	67.94	67.94	01

UnitBUA Table for Building :A (SHILA)

FLOOR	Name	UnitBUA Type	UnitBUA Area	Carpet Area	No. of Rooms	No. of Tenement
GROUND FLOOR PLAN	SPLIT A	FLAT	67.94	58.70	6	1
Total:	•	-	67.94	58.70	6	1

Buildingwise Floor FAR Details

	Building I	Name	Total	
Floor Name	A (SHILA)		Total	
1 looi Ivaille	Proposed Built Up Area	Proposed FAR Area	Total Proposed Built	Total FAR Area
	(Sq.mt.)	(Sq.mt.)	Up Area (Sq.mt.)	(Sq.mt.)
Ground Floor	67.94	67.94	67.94	67.94
Terrace Floor	0.00	0.00	0.00	0.00
Total :	67.94	67.94	67.94	67.94

Building USE/SUBUSE Details

Building Name	Building Use	Building SubUse	Building Structure
A (SHILA)	Residential	Bungalow/ Dwelling / Non Apartment	Non-Highrise

LTP NAME AND SIGNATURE	STRUCTURAL ENG'S NAME AND SIGNATURE	BUILDER NAME AND SIGNATURE
RAVI KUMAR CMC/DFTMN/0024/2017		