Dhanbad Municipal Corporation

SITE VISIT REPORT

Proposal Details

Applicant Name

Owner Name : RAM KUMAR AGARWALLA HUF MUKESH Site Visit Date

: 01 February, 2022 : KUMAR AGARWAL AND LALIT KUMAR AGARWALLA : DMC/BP/0281/W23/2019/ALT2 File No.

Ward No. : W23 Case Type : Addition Alteration

Thana No. : 12 Plot No. OLD NO -

: 1837,1905,191619214193,194,195, 196,197,198,199 & 200 NEW NO Road No. / Name : GANGA APARTMENT , SHANTI BHAWAN , Registration No. JHARIA ROAD, BANK MORE DHANBAD

- 200 ,201 ,202 ,203 ,205 ,278 &

	280						
	Site Visit Checklist						
#	Description	As On Site	Objection	Remark			
1.	Whether Existing at Site	Yes					
2.	Whether connected with an existing public road	Yes					
3.	Status of road	Public					
4.	Nature of Road	Blacktop					
5.	Width of approach road	30.47					
6.	Whether road side drain exists	Yes					
7.	if Whether road side drain exists is Yes - Width	1.21					
8.	if Whether road side drain exists is Yes - Nature	Concrete					
-	if Whether road side drain exists is Yes - Whether connected to	Public Drain					
10.	Whether the site is at road junction	No					
11.	Level of site in relation to approach road	1					
12.	Whether the area is subject to	NA					
13.	Whether the locality is	Developing					
	Distance of the plot from the nearest temple/ monument / Airport/ Other important building	30					
	The vertical and horizontal distance from 33 KV/11 KV electric line	1					
16.	Whether the Site is vacant	No					
17.	if Whether the Site is vacant No - Stage of construction	3					
18.	if Whether the Site is vacant No - No of Storey	3					
19.	if Whether the Site is vacant No - Nature of construction	RCC					
	if Whether the Site is vacant No - Sketch enclosed at page	Yes					
21.	Plot size (As per measurement)(In Sqmt)	5040.1					
	Whether the applicant encroached the Govt. land/road land/any other land/drainage channel	No					
	Sketch site plan showing the location of the site, important land marks and connectivity with the main road is enclosed. (For site not located on main road) at page	yes					
24.	Any other information.	no					
	Verified the Amins report with/without site inspection and found correct	Yes					
26.	Land Use	Commercial					
27.	Road	Yes					
28.	Sewerage	No					
29.	Drainage	Yes					
30.	Water facility	Yes					

Page 1 of 24 Printed on: 27 February, 2022

31.	Availability of drain	Yes	
32.	Telephone	Yes	
33.	Electricity	Yes	
34.	Dealing with inflammable/chemical	No	
35.	Occupancy	No	
36.	EAST	HOUSE	
37.	WEST	BOUNDARY WALL	
38.	NORTH	ROAD	DHANBAD GOVINDPUR MAIN ROAD
39.	SOUTH	PLOT	
40.	Length of the Road(In Mtr.)	Exceeding 1000 meter	
41.	Existing Width of the Road(In Mtr.)	30.47	
42.	Proposed Width of the Road as per Master Plan(In Mtr.)	30.47	
43.	Width of the RoadWidening(In Mtr.)	0	
44.	Plot area (As per deed)	5040.16	

Site Visit Photographs:






Page 2 of 24 Printed on: 27 February, 2022





























































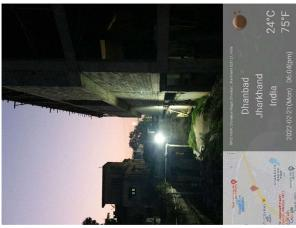




















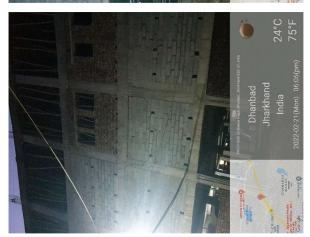









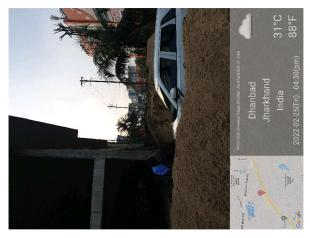





























































































Recommendation: Verified & found Ok

Remark: SITE INSPECTION DONE AND FOUND OKAY. SITE VISIT REPORT IS ATTACHED. PLEASE CHECK FOR FURTHER APPROVAL.

Bikash Kumar Junior Engg

Page 24 of 24 Printed on: 27 February, 2022