## **Dhanbad Municipal Corporation**

## SITE VISIT REPORT

| Proposal Details |                                    |                  |                                  |  |  |  |
|------------------|------------------------------------|------------------|----------------------------------|--|--|--|
| Owner Name       | : RAJESH KUMAR GOYAL, SARITA GOYAL | Site Visit Date  | : 12 January, 2024               |  |  |  |
| Applicant Name   | : AJAY KUMAR KESARI                | File No.         | : DMC/BP/0404/W23/2023           |  |  |  |
| Ward No.         | : W23                              | Case Type        | : New                            |  |  |  |
| Thana No.        | : 12                               | Plot No.         | OLD - 1272, 1273, NEW - 898, 899 |  |  |  |
| Road No. / Name  | :                                  | Registration No. | : DMC/ENG/0007/2021              |  |  |  |

|     | Site Visit Checklist  |            |           |  |  |  |
|-----|---|------------|-----------|--|--|--|
| #   | Description   | As On Site | Objection | Remark   |  |  |
| 1.  | Whether Existing at Site  | Yes        |           |  |  |  |
| 2.  | Whether connected with an existing public road  | Yes        |           |  |  |  |
| 3.  | Status of road  | Public     |           |  |  |  |
| 4.  | Nature of Road  | Blacktop   |           |  |  |  |
| 5.  | Width of approach road  | 30.47 M    |           |  |  |  |
| 6.  | Whether road side drain exists  | No         |           |  |  |  |
| 7.  | if Whether road side drain exists is No - Distance from nearest drain   | 200 M      |           |  |  |  |
| 8.  | if Whether road side drain exists is No - easibility to connect   | No         |           |  |  |  |
| 9.  | if Whether road side drain exists is No - Scope of widening of road   | NO         |           |  |  |  |
| 10. | Whether the site is at road junction  | No         |           |  |  |  |
| 11. | Level of site in relation to approach road  | ROAD LEVEL |           |  |  |  |
| 12. | Whether the area is subject to  | NA         |           |  |  |  |
| 13. | Whether the locality is   | Developing |           |  |  |  |
| 14. | Distance of the plot from the nearest temple/<br>monument / Airport/ Other important building   | 100 M      |           | KALYANI PLAZA  |  |  |
| 15. | The vertical and horizontal distance from 33 KV/11 KV electric line   | 6 M        |           |  |  |  |
| 16. | Whether the Site is vacant  | No         |           | AC shed structure is<br>existing in whole of<br>plot |  |  |
| 17. | if Whether the Site is vacant No - Stage of construction  | 1          |           |  |  |  |
| 18. | if Whether the Site is vacant No - No of Storey   | 1          |           |  |  |  |
| 19. | if Whether the Site is vacant No - Nature of construction   | AC Shed    |           |  |  |  |
| 20. | if Whether the Site is vacant No - Sketch enclosed at page  | Yes        |           |  |  |  |
| 21. | Plot size (As per measurement)(In Sqmt)   | 667.62     |           |  |  |  |
| 22. | Whether the applicant encroached the Govt. land/road land/any other land/drainage channel   | No         |           |  |  |  |
| 23. | Sketch site plan showing the location of the site,<br>important land marks and connectivity with the main<br>road is enclosed. (For site not located on main road) at<br>page | YES        |           |  |  |  |
| 24. | Any other information.  | NO         |           |  |  |  |
| 25. | Verified the Amins report with/without site inspection and found correct  | Yes        |           |  |  |  |
| 26. | Land Use  | Commercial |           |  |  |  |
| 27. | Road  | Yes        |           |  |  |  |
| 28. | Sewerage  | No         |           |  |  |  |

| 29. | Drainage   | No                      |                                     |
|-----|--|-------------------------|-------------------------------------|
| 30. | Water facility   | Yes                     |                                     |
| 31. | Availability of drain                                  | No                      |                                     |
| 32. | Telephone  | Yes                     |                                     |
| 33. | Electricity  | Yes                     |                                     |
| 34. | Dealing with inflammable/chemical                      | No                      |                                     |
| 35. | Occupancy  | No                      |                                     |
| 36. | EAST   | K.S. MARBLE SHOP        |                                     |
| 37. | WEST   | ROAD                    | 3.65 M WIDE ROAD                    |
| 38. | NORTH  | BALIAPUR HIRAK<br>ROAD  | 30.47 M WIDE ROAD                   |
| 39. | SOUTH  | VACANT LAND             |                                     |
| 40. | Length of the Road(In Mtr.)                            | Exceeding 1000<br>meter |                                     |
| 41. | Existing Width of the Road(In Mtr.)                    | 30.47                   |                                     |
| 42. | Proposed Width of the Road as per Master Plan(In Mtr.) | 7.5                     | ROAD WIDTH AS PER<br>LENGTH OF ROAD |
| 43. | Width of the RoadWidening(In Mtr.)                     | 0                       |                                     |
| 44. | Plot area (As per deed)                                | 667.97                  |                                     |

## Site Visit Photographs :










































**Recommendation** : Verified & found Ok

**Remark** : Site Inspection has been done . AC shed structure is existing in whole of plot. Site visit report is attached.Please check for further approval.

Rajesh Kumar Junior Engg