Dhanbad Municipal Corporation

SITE VISIT REPORT

Proposal Details

Owner Name : SHRAVANI ROY Site Visit Date : 11 July, 2023

Applicant Name : PARTHA PAL File No. : DMC/BP/0152/W30/2023

Ward No. : W30 Case Type : New

Thana No. : 46 Plot No. 58 (NEW 129)

Road No. / Name : MANITAND, DHANBAD. Registration No. : DMC/ENG/0021/2016

	Site Visit Checklist							
#	Description	As On Site	Objection	Remark				
1.	Whether Existing at Site	Yes						
2.	Whether connected with an existing public road	Yes						
3.	Status of road	Public						
4.	Nature of Road	Concrete						
5.	Width of approach road	2.50 M						
6.	Whether road side drain exists	No						
	if Whether road side drain exists is No - Distance from nearest drain	300 M						
	if Whether road side drain exists is No - easibility to connect	No						
	if Whether road side drain exists is No - Scope of widening of road	YES						
10.	Whether the site is at road junction	No						
11.	Level of site in relation to approach road	ROAD LEVEL						
12.	Whether the area is subject to	NA						
13.	Whether the locality is	Developing						
	Distance of the plot from the nearest temple/ monument / Airport/ Other important building	20 M		TEMPLE				
	The vertical and horizontal distance from 33 KV/11 KV electric line	20 M						
16.	Whether the Site is vacant	Yes						
17.	Plot size (As per measurement)(In Sqmt)	133.31						
	Whether the applicant encroached the Govt. land/road land/any other land/drainage channel	No						
i	Sketch site plan showing the location of the site, important land marks and connectivity with the main road is enclosed. (For site not located on main road) at page	YES						
20.	Any other information.	NO						
	Verified the Amins report with/without site inspection and found correct	Yes						
22.	Land Use	Residential						
23.	Road	Yes						
24.	Sewerage	No						
25.	Drainage	No						
26.	Water facility	No						
27.	Availability of drain	No						
28.	Telephone	Yes						
29.	Electricity	Yes						
30.	Dealing with inflammable/chemical	No						


Page 1 of 4 Printed on: 11 July, 2023

31.	Occupancy	No	
32.	EAST	VACANT LAND	
33.	WEST	HOUSE	
34.	NORTH	ROAD	
35.	SOUTH	VACANT LAND	
36.	Length of the Road(In Mtr.)	Up to 50 meter	
37.	Existing Width of the Road(In Mtr.)	2.5	
38.	Proposed Width of the Road as per Master Plan(In Mtr.)	3.6	ROAD WIDTH AS PER LENGTH OF ROAD
39.	Width of the RoadWidening(In Mtr.)	0.55	
40.	Plot area (As per deed)	133.59	

Site Visit Photographs:



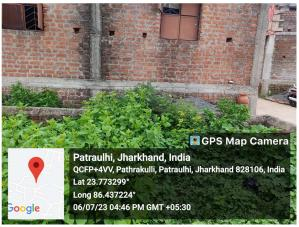





Page 2 of 4 Printed on: 11 July, 2023













Recommendation: Verified & found Ok

Remark: Site Inspection done and found okay. Site visit report is attached. Please check for further approval.

Rajesh Kumar Junior Engg

Page 4 of 4 Printed on: 11 July, 2023